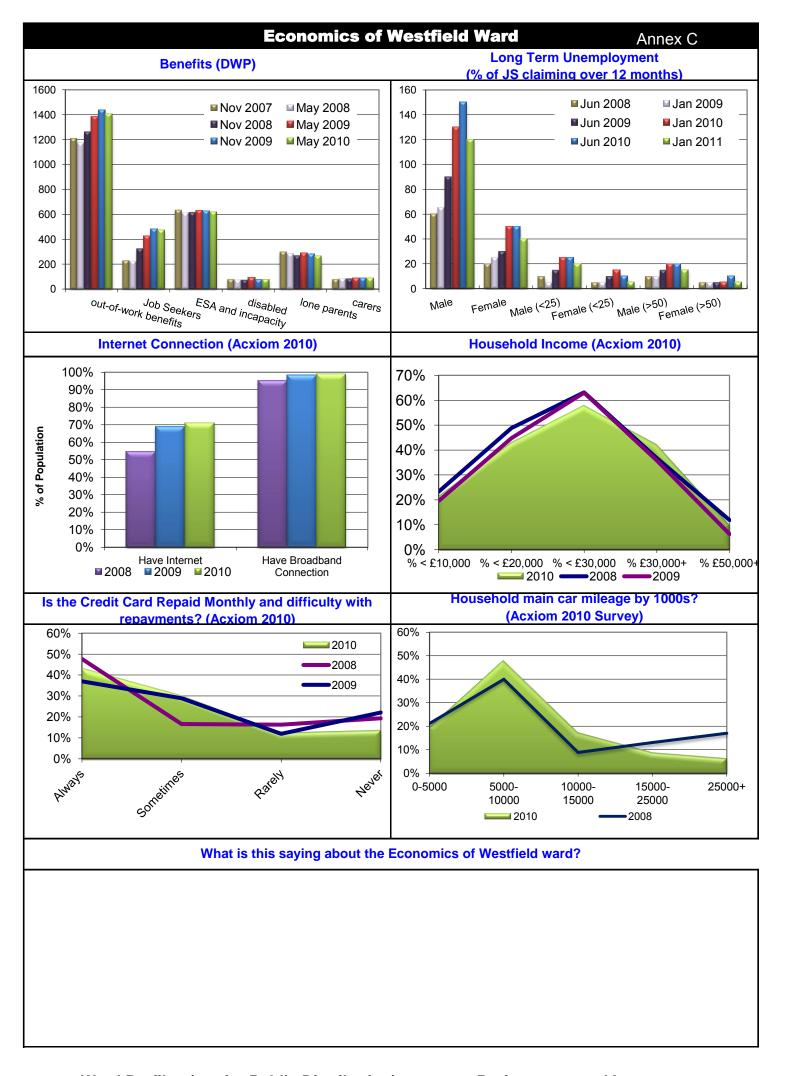
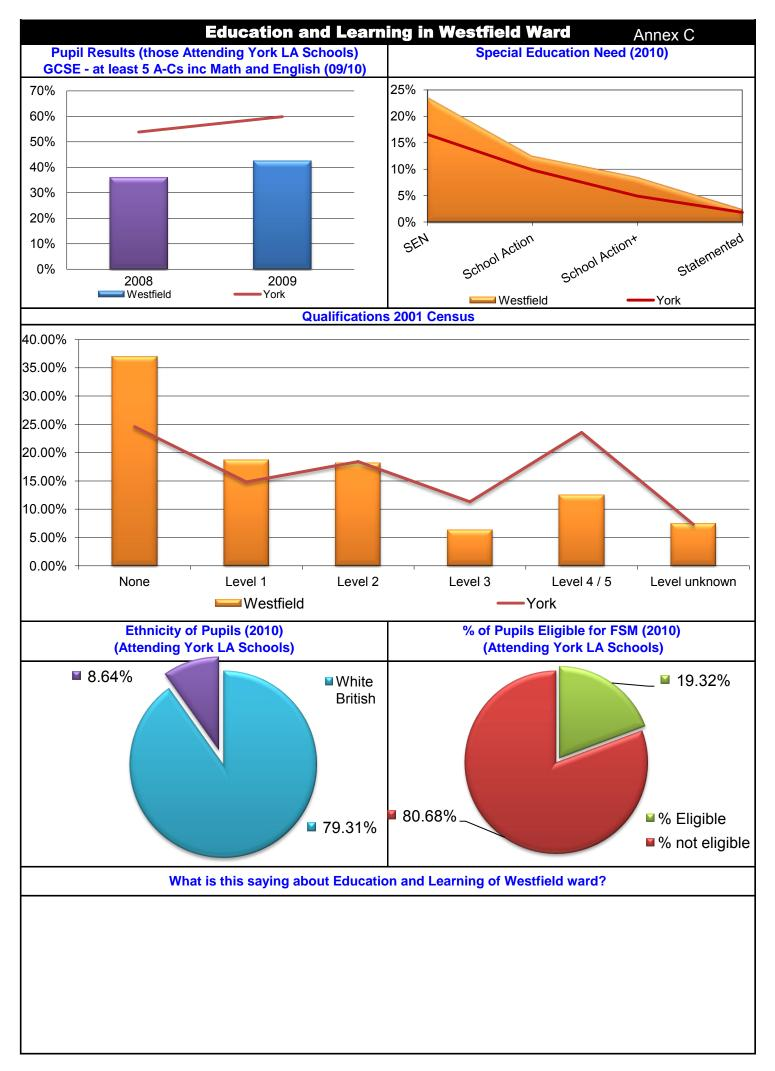


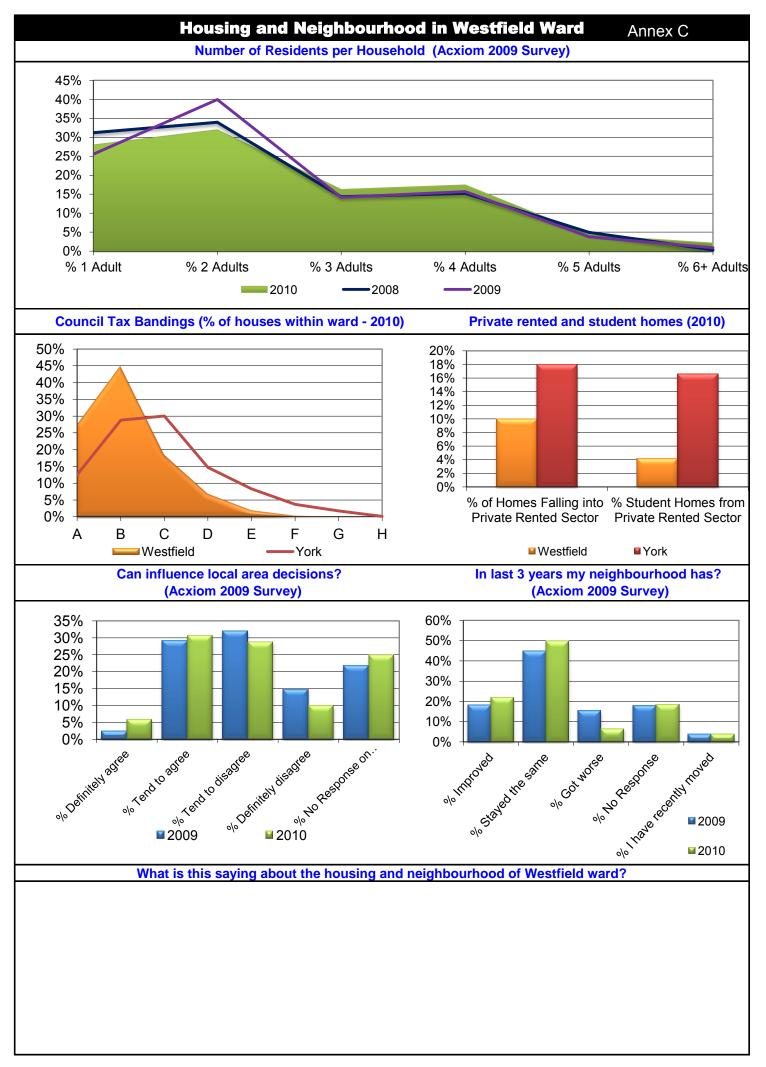
Ward Profiles (not for Public Distribution) - contact Performance and Improvement Team for further information about the profiles.



Ward Profiles (not for Public Distribution) - contact Performance and Improvement Team for further information about the profiles.







| | | Glossary Annex C | |
|---|---|---|--|
| Acxiom Customer Survey 2009 | The Acxiom Customer Survey 2009 profiles wards based on a commercial survey. It is a way of profiling the customers of a council in a particular area. | | |
| ASB | Anti Social Behaviour - recorded incidents from 4 areas; Police, YPAL, NYFRS and EPU | | |
| Census | All these indicators come from the 2001 census and therefore may be out of date but have been used where there is no alternative. | | |
| Child Poverty | Number of children living in families in receipt of CTC whose reported income is less than 60 per cent of the median income or in receipt of IS or (Income-Based) JSA, divided by the total number of children in the area (determined by Child Benefit data) | | |
| D.O.T. | Direction of Travel - whether the indicator has moved up or down since the last available update/release. | | |
| DWP | Department for Work and Pensions | | |
| EPU | Environmental Protection Unit | | |
| Indices of Multiple Deprivation (IMD) | The Index of Multiple Deprivation combines a number of indicators, chosen to cover a range of economic, social and housing issues, into a single deprivation score for each small area in England. | | |
| | The Indices are used widely to analyse patterns of deprivation, identify areas that would benefit from special initiatives or programmes and as a tool to determine eligibility for specific funding streams. | | |
| | Crime | This domain measures the rate of recorded crime for four major crime types, representing the risk of personal and material victimisation at a small area level. | |
| | Employment | This domain measures employment deprivation conceptualised as involuntary exclusion of the working age population from the labour market. | |
| | Income | The purpose of this domain is to capture the proportion of the population, and their income levels. | |
| | Health and Disability | This domain measures rates of poor health, early mortality and disability in an area and covers the entire age range. | |
| | | This domain captures the extent of deprivation in terms of education, skills and training in a local area. The indicators are structured into two sub domains: one relating to education deprivation for children/young people in the area, and one relating to lack of skills and qualifications among a subset of the working age adult population. | |
| | Barriers to Housing | The purpose of this domain is to measure barriers to housing and key local services. The indicators are structured into two sub-domains: 'geographical barriers', and 'wider barriers' which includes issues relating to access to housing, such as affordability. | |
| | Living Environment | This domain focuses on deprivation with respect to the characteristics of the environment. It comprises two sub-domains: the 'indoors' living environment which measures the quality of housing, and the 'outdoors' living environment which contains two measures about air quality and road traffic accidents. | |
| NOMIS | Nomis is a service provided by the Office for National Statistics, ONS, to give you free access to the most detailed and up-to-date UK labour market | | |
| NYFSP | North Yorkshire Fire and Rescue | | |
| Place Survey | The Place Survey is used to measure how residents experience several aspects of life. | | |
| Out of Work Benefits | Out of Work Benefits covers several categories of benefits including; job seekers, incapacity, lone parent, carer, disabled and bereaved. | | |
| YPAL | York Pride Action Line | | |